


Orienteering Event Safety Plan The Rolls

The Rolls Tonto National Forest, Arizona




Event Director		Cell:
Cell Reception	Coverage maps indicate cell phone reception is 0 to 1 bar. 911 reception will require travel southbound on Hwy 87 (Beeline Hwy). Reports indicate coverage could be available at Hwy 87 overpass and Bush Hwy.	
Emergency Medical Service	Ambulance Police Fire Search	911 (reception is spotty and unreliable)
For Responders	Event Location - Registration Table	
	Approximately 5 miles northeast of the Beeline Highway/Bush Highway Junction on AZ87. Tonto National Forest, Arizona	
Event Location (UTM)	454029, 3725674	
Event Location (Lat/Long) 33.616657	33.669966, -111.495887 33°40'11.88"N, 111°29'45.19"W	
Event Location (Directions)	 Via the Beeline Highway (AZ 87) From the Loop 202 and Country Club (exit 13), Go northeast on the Beeline Highway for 27 miles to the exit just before milepost 204, the "Four Peaks" exit. Turn east and travel 0.8 miles to the event site. Look for an orange and white orienteering "sandwich board" on the south side of the road in the OHV parking area. 	
Contacts		
Local Emergency Room Hospital	Dignity Health AZ General Hospital Emergency Room-Mesa (480) 398-7340 1833 N Power Rd, Mesa, AZ 85205	Approximately 25 miles Directions: see Attachment 1
Park Ranger	Cave Creek Ranger Station (480) 595-3300 - non emergency 40202 North Cave Creek Rd., Scottsdale, AZ	
Police Department	Maricopa Sheriffs Office (602) 876-1869 – non emergency (16705 E Ave of the Fountains, Fountain Hills, AZ	
Fire Department	Rural/Metro Fire Station 822 (480) 837-9820- non emergency 16426 E Palisades Blvd, Fountain Hills, AZ	

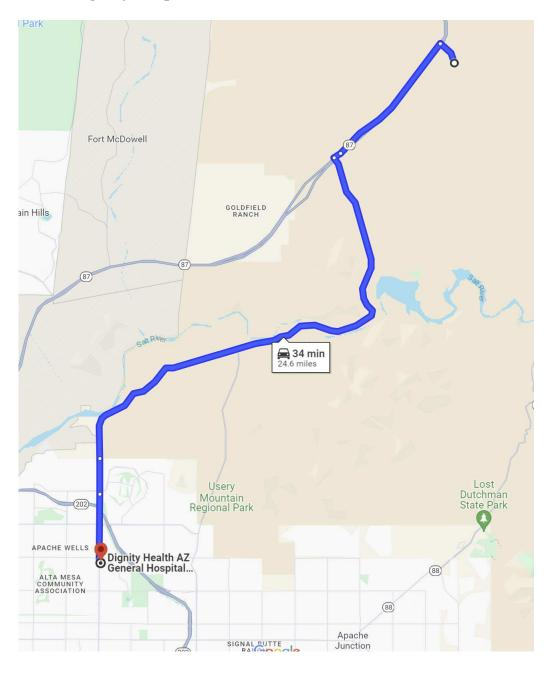


Orienteering Event Safety Plan

The Rolls
Tonto National Forest,
Arizona



Attachment 1 Map to Local Emergency Hospital



Page 2 of 2